BioEarth: A Regional-Scale Earth System Model to Inform Land and Water Management Decisions

Jennifer Adam¹, Kirti Rajagopalan¹, Claudio Stöckle¹, Chad Kruger¹, Michael Brady¹, Michael Barber¹, Kiran Chinnayakanahalli⁷, Georgine Yorgey¹, Roger Nelson¹, Shifa Dinesh¹, Keyvan Malek¹, Jon Yoder¹, Serena Chung¹, Joe Vaughan¹, Fok-Yan Leung¹, Brian K. Lamb¹, R. Dave Evans¹, John Harrison¹, Jennie Stephens⁵, Alex Guenther³, Ananth Kalyanaraman¹, L. Ruby Leung⁴, Mingliang Liu¹, Christina Tague⁶, Andy Perleberg¹, Yong Chen², Todd Norton¹, Xiaoyan Jiang³, Jun Zhu⁶

(1) Washington State U., (2) Oregon State U., (3) NCAR, (4) PNNL, (5) Clark U., (6) U. of California, Santa Barbara, (7) Air-Worldwide

ABSTRACT

For better management in the face of climate change, Earth system models must explicitly account for natural resource and agricultural management activities. Including cropping systems, water management, and economic models into an Earth system modeling framework can help in answering questions related to the impacts of climate change on water resource availability, water demand, crop productivity, and environmental impacts. Herein we describe example results from integrated modeling efforts over the Pacific Northwest (PNW) region. Results were designed with the intent to inform decision making by water managers and agricultural producers, the utility for whom is enhanced through stakeholder input throughout model development.

The Biosphere-relevant Earth System Model (BioEarth) http://www.cereo.wsu.edu/bioearth/

Motivation: The 21st Century's Grand Challenges include understanding how changes in the balance of nutrients -- carbon, oxygen, hydrogen, nitrogen, sulfur, and phosphorus -- in soil, water, and air affect the functioning of ecosystems, atmospheric chemistry, and human health.

Objective: To improve the understanding of regional and decadal-scale $C:N:H_2O$ interactions in context of global change to better inform decision makers involved in natural and agricultural resource management, we are developing a new earth system modeling framework that will explicitly address N and C flows in the context of decadal climate variability. The framework includes atmospheric models (for meteorology and atmospheric chemistry), land surface models (for hydrology, cropping systems, and biogeochemical cycling), aquatic models (for reservoir operations and nutrient export in rivers), and economic models.

den's

CCSM4: Global Climate

Large-scale T, P, U, V, W, Q, R

Coupled Land-Atmosphere

CMAQ: Atmospheric

WRF: Meteorology

VIC: Hydrology CropSyst/RHESSys

Terrestrial Nutrient

Dynamics

MEGAN: Biogenic

Emission

Regional

Economics

Agricultural

Nutrient and

Water Use

Altered

Oregon State

Streamflow, eservoir Storage

Soil moisture, LAI, canopy *T & R*

Meteorology

(T, P, U, V, W)Q, R) mistr

and .

Energy fluxes,

soil moisture, surface albedo,

and emissions of VOC, NO_X, NH₃, N₂O, & CO₂

Global NEWS:

Nutrient Transport in Channels

Nutrients, Sediment

Transport & Retention

L.C.P.

Biosphere-relevant earth system model

Aerosol optical

properti CCN

BíoEarth

Atmospheric

Ferrestrial

Aquatic

of NO₃, NH₄⁺, Hg, and S

Runoff & Baseflow; Irrigation Withdrawals

Streamflow

Routing

Unaltered

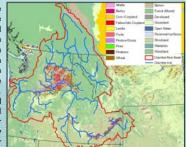
olSim: Reservoir

Operations & Withdrawals

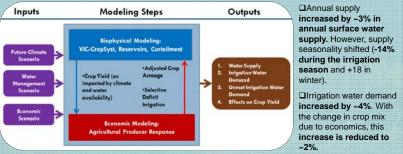
Example Results: The Columbia River Basin (CRB) Water Supply and Demand Forecast for Year 2030

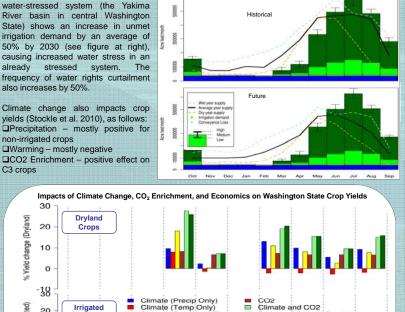
Over the PNW region, temperature is projected to rise between 1-5°C with the greatest warming in the summer; while precipitation seasonality changes will result in even wetter winters and drier summers, with little certainty as to changes in annual precipitation (Mote and Salathe 2010). These changes will diminish surface water availability during the growing season and increase irrigation water demand, with negative consequences for irrigated agriculture (Elsner et al. 2010; Vano et al. 2010). We applied an integrated modeling framework (1. coupled hydrology and cropping systems model, 2. reservoir and water curtailment model, and 3. economics model) to study future water supply and irrigation water demand over the CRB for improved water resources management.

Application over the area's most



Yakima River Basin Supply and Demand





Climate (Precip Only) Climate (Temp Only) Climate (Precip and Temp) CO2 Climate and CO2 Climate, CO2 and CropMix Change (Irrigated) 20 Crops 10 0 **Vield** -10 -20 wheat Grass hay Apples Timothy asture Potatoes ð Sweet Winter Spring Link to report: http://www.ecy.wa.gov/programs/wr/cwp/crwmp.html

BioEarth Collaborators







Funding Sources





